

Approval Condition:

This Plan Sanction is issued subject to the following conditions:

1. Sanction is accorded for the Residential Building at 4, GIDDAKONENAHALLI, Bangalore. a).Consist of 1Stilt + 1Ground + 2 only.

2. Sanction is accorded for Residential use only. The use of the building shall not be deviated to any

3.19.62 area reserved for car parking shall not be converted for any other purpose. 4.Development charges towards increasing the capacity of water supply, sanitary and power main has to be paid to BWSSB and BESCOM if any.

5. Necessary ducts for running telephone cables, cubicles at ground level for postal services & space for dumping garbage within the premises shall be provided. 6. The applicant shall INSURE all workmen involved in the construction work against any accident

/ untoward incidents arising during the time of construction. 7. The applicant shall not stock any building materials / debris on footpath or on roads or on drains.

The debris shall be removed and transported to near by dumping yard. 8. The applicant shall maintain during construction such barricading as considered necessary to

prevent dust, debris & other materials endangering the safety of people / structures etc. in & around the site.

9. The applicant shall plant at least two trees in the premises. 10.Permission shall be obtained from forest department for cutting trees before the commencement

11.License and approved plans shall be posted in a conspicuous place of the licensed premises. The building license and the copies of sanctioned plans with specifications shall be mounted on

a frame and displayed and they shall be made available during inspections. 12. If any owner / builder contravenes the provisions of Building Bye-laws and rules in force, the Architect / Engineer / Supervisor will be informed by the Authority in the first instance, warned in the second instance and cancel the registration if the same is repeated for the third time.

13. Technical personnel, applicant or owner as the case may be shall strictly adhere to the duties and responsibilities specified in Schedule - IV (Bye-law No. 3.6) under sub section IV-8 (e) to (k). 14. The building shall be constructed under the supervision of a registered structural engineer. 15.On completion of foundation or footings before erection of walls on the foundation and in the case

of columnar structure before erecting the columns "COMMENCEMENT CERTIFICATE" shall be obtained. 16. Drinking water supplied by BWSSB should not be used for the construction activity of the building. 17. The applicant shall ensure that the Rain Water Harvesting Structures are provided & maintained in good repair for storage of water for non potable purposes or recharge of ground water at all times having a minimum total capacity mentioned in the Bye-law 32(a).

18.If any owner / builder contravenes the provisions of Building Bye-laws and rules in force, the authority will inform the same to the concerned registered Architect / Engineers / Supervisor in the first instance, warn in the second instance and cancel the registration of the professional if the same is repeated for the third time.

19. The Builder / Contractor / Professional responsible for supervision of work shall not shall not materially and structurally deviate the construction from the sanctioned plan, without previous approval of the authority. They shall explain to the owner s about the risk involved in contravention of the provisions of the Act, Rules, Bye-laws, Zoning Regulations, Standing Orders and Policy Orders of

the BBMP 20.In case of any false information, misrepresentation of facts, or pending court cases, the plan

Special Condition as per Labour Department of Government of Karnataka vide ADDENDUM (HosadaagiHoodike) Letter No. LD/95/LET/2013, dated: 01-04-2013 :

Applicant / Builder / Owner / Contractor and the construction workers working in the construction site with the "Karnataka Building and Other Construction workers Welfare Board"should be strictly adhered to

2. The Applicant / Builder / Owner / Contractor should submit the Registration of establishment and list of construction workers engaged at the time of issue of Commencement Certificate. A copy of the same shall also be submitted to the concerned local Engineer in order to inspect the establishment and ensure the registration of establishment and workers working at construction site or work place. 3. The Applicant / Builder / Owner / Contractor shall also inform the changes if any of the list of workers engaged by him.

4.At any point of time No Applicant / Builder / Owner / Contractor shall engage a construction worker in his site or work place who is not registered with the "Karnataka Building and Other Construction workers Welfare Board".

1.Accommodation shall be provided for setting up of schools for imparting education to the children o f construction workers in the labour camps / construction sites.

2.List of children of workers shall be furnished by the builder / contractor to the Labour Department

which is mandatory. 3.Employment of child labour in the construction activities strictly prohibited.

4. Obtaining NOC from the Labour Department before commencing the construction work is a must. 5.BBMP will not be responsible for any dispute that may arise in respect of property in question.

6.In case if the documents submitted in respect of property in question is found to be false or fabricated, the plan sanctioned stands cancelled automatically and legal action will be initiated.

the Assistant Director of town planning (RR NAGAR) on date:06/03/2020 vide lp number: BBMP/Ad.Com./RJH/2426/19-20

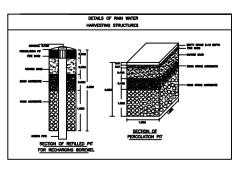
The plans are approved in accordance with the acceptance for approval by

to terms and conditions laid down along with this building plan approval.

Validity of this approval is two years from the date of issue.

ASSISTANT DIRECTOR OF TOWN PLANNING (RR NAGAR)


BHRUHAT BENGALURU MAHANAGARA PALIKE



COLOR INDEX

PLOT BOUNDARY ABUTTING ROAD PROPOSED WORK (COVERAGE AREA) EXISTING (To be retained)

EXISTING (To be demolished)



	·	
AREA STATEMENT (BBMP)	VERSION NO.: 1.0.11	
AREA STATEMENT (BBIVIF)	VERSION DATE: 01/11/2018	
PROJECT DETAIL:	•	
Authority: BBMP	Plot Use: Residential	
Inward_No: BBMP/Ad.Com./RJH/2426/19-20	Plot SubUse: Plotted Resi development	
Application Type: Suvarna Parvangi	Land Use Zone: Residential (Main)	
Proposal Type: Building Permission	Plot/Sub Plot No.: 4	
Nature of Sanction: New	Khata No. (As per Khata Extract): 532/04	
Location: Ring-III	Locality / Street of the property: GIDDAKONE	NAHALLI
Building Line Specified as per Z.R: NA		
Zone: Rajarajeshwarinagar		
Ward: Ward-072		
Planning District: 301-Kengeri		
AREA DETAILS:		SQ.MT.
AREA OF PLOT (Minimum)	(A)	72.86
NET AREA OF PLOT	(A-Deductions)	72.86
COVERAGE CHECK		
Permissible Coverage area (7	, , , , , , , , , , , , , , , , , , ,	54.65
Proposed Coverage Area (46		33.98
Achieved Net coverage area	,	33.98
Balance coverage area left (2	28.37 %)	20.67
FAR CHECK		
Permissible F.A.R. as per zor		127.51
	and II (for amalgamated plot -)	0.00
Allowable TDR Area (60% of	·	0.00
Premium FAR for Plot within I	. ,	0.00
Total Perm. FAR area (1.75)		127.51
Residential FAR (86.27%)		90.28
Proposed FAR Area		104.64
Achieved Net FAR Area (1.4	4)	104.64
Balance FAR Area (0.31)		22.87
BUILT UP AREA CHECK		
Proposed BuiltUp Area		166.69
Achieved BuiltUp Area		166.69
	· · · · · · · · · · · · · · · · · · ·	

Approval Date: 03/06/2020 3:55:38 PM

Payment Details

PROPERTYNO:05.

1.47M

□ 9.90N

7.36M

PROPERTY NO:03.

SITE PLAN SCALE 1:200

Sr No.	Challan Number	Receipt Number	Amount (INR)	Payment Mode	Transaction Number	Payment Date	Remark
1	BBMP/42314/CH/19-20	BBMP/42314/CH/19-20	750	Online	9882226573	02/19/2020 12:16:45 PM	-
	No.	Head		Amount (INR)	Remark		
	1	Scrutiny Fee		750	1		

OWNER / GPA HOLDER'S SIGNATURE

OWNER'S ADDRESS WITH ID NUMBER & CONTACT NUMBER: RAGHAVENDRA C. P. NO:131. 3RD MAIN. NEAR HVR CONVENT

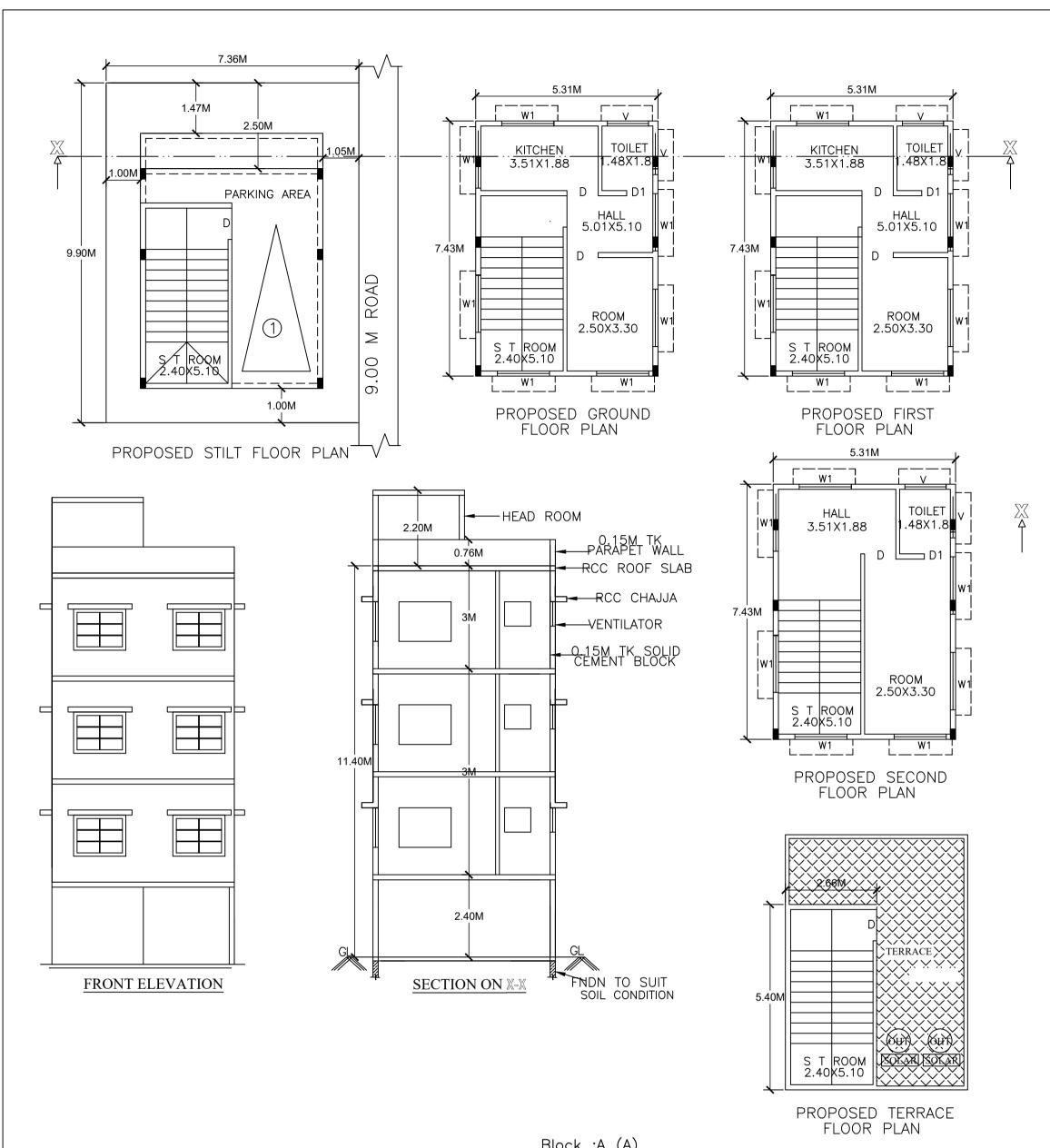
ARCHITECT/ENGINEER /SUPERVISOF SUSHMITHA S #3(nagarabhavi BCC/

PROJECT TITLE:

PROPOSED RESIDENTIAL BUILDING FOR RAGHAVENDRA.C.P. ON SITE NO:04, KHATHA NO:532\04, GIDADAKONEHALLI, HEROHALLI, BENGALURU WARD NO:72.

1550107329-18-02-2020 **DRAWING TITLE:** 04-42-15\$_\$24X32

SG2 W72 SHEET NO: 1 RAGHAVENDRA



Block USE/SUBUSE Details

Block Name	Block Use	Block SubUse	Block Structure	Block Land Use Category
A (A)	Residential	Plotted Resi development	Bldg upto 11.5 mt. Ht.	R
Required P	arking(Table	7a)		

Block SubUse (Sq.mt.) Reqd. Prop. Reqd./Unit Reqd. A (A) 50 - 225 Residential development

Parking Check (Table 7b)

Total:

Vehicle Type	Re	eqd.	Achieved		
	No.	Area (Sq.mt.)	No.	Area (Sq.mt.)	
Car	1	13.75	1	13.75	
Total Car	1	13.75	1	13.75	
TwoWheeler	-	13.75	0	0.00	
Other Parking	-	-	-	5.87	
Total		27.50	19.62		

FAR &Tenement Details

									FI
	Proposed Total FAR					GRO			
Block	No. of Same	Total Built Up	Deduction	ons (Area in	Sq.mt.)	FAR Area	Area	Tnmt (No.)	FLOC
DIOCK	Bldg	Area (Sq.mt.)				(Sq.mt.)		` '	SECO
			StairCase	Void	Parking	Resi.	(Sq.mt.)		FLOC
A (A)	1	166.69	14.36	28.08	19.62	90.27	104.63	02	FIRS
Grand Total:	1	166.69	14.36	28.08	19.62	90.27	104.63	2.00	PLAN
					1	J 0.=.			1 7

1

BIOCK :A (A)							
Total Built Up Area (Sq.mt.)	Deducti	ions (Area in S	· ,	Proposed FAR Area (Sq.mt.)	Total FAR Area (Sq.mt.)	Tnmt (No.)	
	StairCase	Void	Parking	Resi.			
14.36	14.36	0.00	0.00	0.00	0.00	00	
39.45	0.00	9.36	0.00	30.09	30.09	00	
39.45	0.00	9.36	0.00	30.09	30.09	01	
39.45	0.00	9.36	0.00	30.09	30.09	01	
33.98	0.00	0.00	19.62	0.00	14.36	00	
166.69	14.36	28.08	19.62	90.27	104.63	02	
1							
166.69	14.36	28.08	19.62	90.27	104.63	02	
	Total Built Up Area (Sq.mt.) 14.36 39.45 39.45 39.45 39.65 39.81 166.69	Total Built Up Area (Sq.mt.) StairCase 14.36 39.45 0.00 39.45 0.00 39.45 0.00 39.45 0.00 166.69 14.36	Total Built Up Area (Sq.mt.) StairCase Void 14.36 14.36 0.00 39.45 0.00 9.36 39.45 0.00 9.36 39.45 0.00 9.36 39.45 0.00 9.36 39.85 0.00 0.00 166.69 14.36 28.08	Total Built Up Area (Sq.mt.) StairCase Void Parking 14.36 14.36 0.00 0.00 39.45 0.00 9.36 0.00 39.45 0.00 9.36 0.00 39.45 0.00 9.36 0.00 33.98 0.00 0.00 19.62 166.69 14.36 28.08 19.62	Total Built Up Area (Sq.mt.) Deductions (Area in Sq.mt.) Proposed FAR Area (Sq.mt.) StairCase Void Parking Resi. 14.36 14.36 0.00 0.00 0.00 39.45 0.00 9.36 0.00 30.09 39.45 0.00 9.36 0.00 30.09 33.98 0.00 0.00 19.62 0.00 166.69 14.36 28.08 19.62 90.27	Total Built Up Area (Sq.mt.) Deductions (Area in Sq.mt.) Proposed FAR Area (Sq.mt.) 14.36 14.36 0.00 0.00 0.00 0.00 39.45 0.00 9.36 0.00 30.09 30.09 39.45 0.00 9.36 0.00 30.09 30.09 39.45 0.00 9.36 0.00 30.09 30.09 39.45 0.00 9.36 0.00 30.09 30.09 33.98 0.00 0.00 19.62 0.00 14.36 166.69 14.36 28.08 19.62 90.27 104.63	

SCHEDULE OF JOINERY:

BLOCK NAME	NAME	LENGTH	HEIGHT	NOS
A (A)	D1	0.76	2.10	03
A (A)	D	0.91	2.10	05

LENGTH

1.52

1.50

27

SCHEDULE OF JOINERY:

NAME

W1

UnitBUA Table for Block :A (A)

BLOCK NAME

	FLOOR	Name	UnitBUA Type	UnitBUA Area	Carpet Area	No. of Rooms	No. of Tenement
lo.)	GROUND FLOOR PLAN	1	FLAT	30.09	26.36	4	1
	SECOND FLOOR PLAN	SPLIT 1	FLAT	0.00	0.00	3	0
.00	FIRST FLOOR PLAN	SPLIT 1	FLAT	60.19	52.72	4	1
.00	Total:			OU 38	70.09	11	2